PLANNED UNIT DEVELOPMENT STAFF REPORT Date: December 15, 2005

APPLICANT UMS-Wright School

DEVELOPMENT NAME UMS-Wright School

LOCATION 65 Mobile Street

(Southwest corner of North Mobile Street and Old Shell Road, extending South and West to the Illinois Central Gulf Railroad right-of-way and the South terminus of Martin

Street)

CITY COUNCIL

DISTRICT District 1

PRESENT ZONING R-1, Single-Family Residential

AREA OF PROPERTY 46.3+ Acres

CONTEMPLATED USE Amend Previously Approved Master Plan for expanded

parking and traffic access changes at an existing school in

an R-1, Single-Family Residential district.

TIME SCHEDULE

FOR DEVELOPMENT Immediate

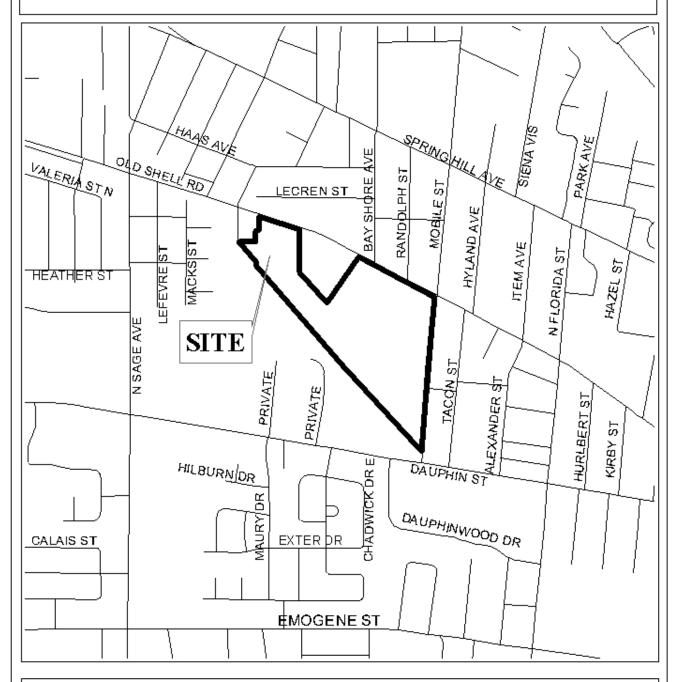
REMARKS The applicant is requesting a one year extension of a

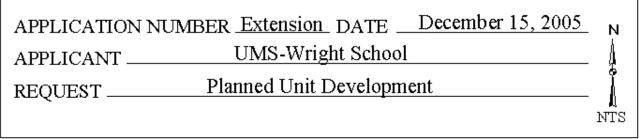
previously approved PUD.

Construction has begun on portions of the proposed expansion as indicated on the Master Plan, and as amended by the most recent PUD approval. Therefore, approval of the extension would be appropriate.

RECOMMENDATION Based on the preceding, it is recommended that this application for extension be approved.

LOCATOR MAP





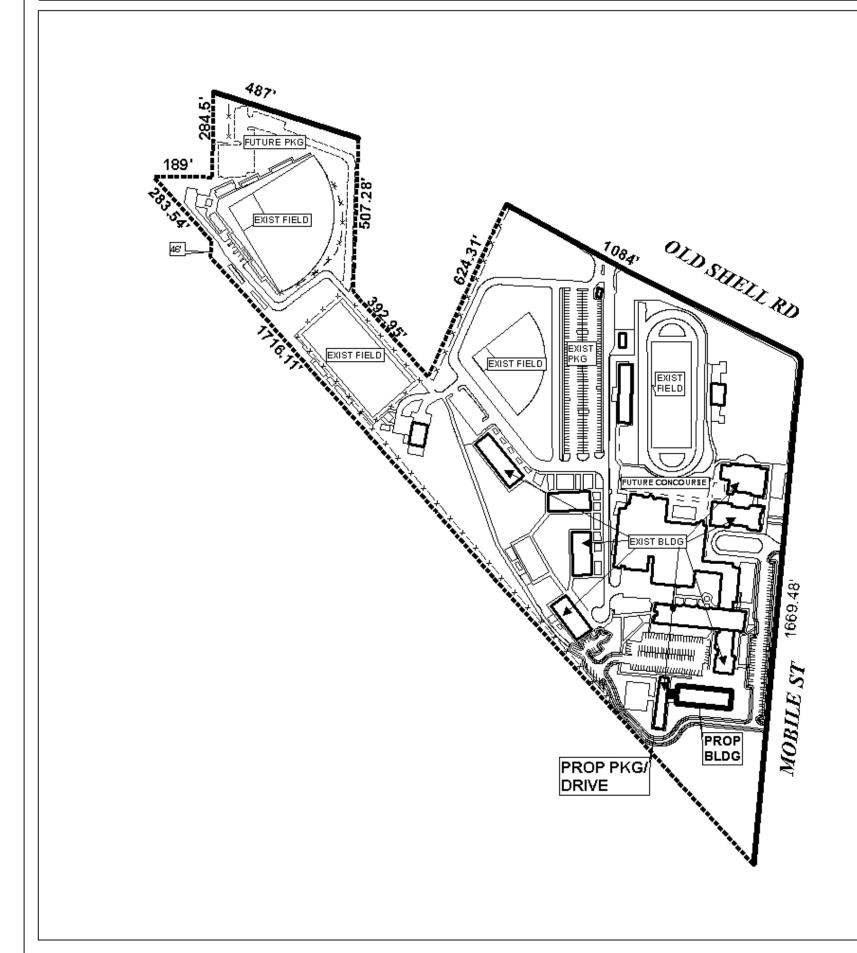
PLANNING COMMISSION VICINITY MAP - EXISTING ZONING



The site is surrounded by various commercial and residential uses.

Extension December 15, 2005 APPLICATION NUMBER DATE APPLICANT. UMS-Wright School Planned Unit Development REQUEST. LEGEND NTS R-2 R-B H-B LB-2B-2 B-3 R-3 B-1 B-5

SITE PLAN



The site is located on the southwest corner of Mobile Street and Old Shell Road extending South and West to the Illinois Central Gulf Railroad right-of-way and the South terminus of Martin Street. The plan illustrates the existing structures, parking areas along with the proposed buildings, drives, parking areas, and concourse

