EXTENSION

PLANNED UNIT DEVELOPMENT AND

SUBDIVISION EXTENSION STAFF REPORT Date: May 6, 2004

DEVELOPMENT NAME Heron Lakes Subdivision, Phase One, Resubdivision of Lot

61

SUBDIVISION NAME Heron Lakes Subdivision, Phase One, Resubdivision of Lot

61

LOCATION 1104 Heron Lakes Circle

(West side Of Heron Lakes Circle, 75'+ South of Heron

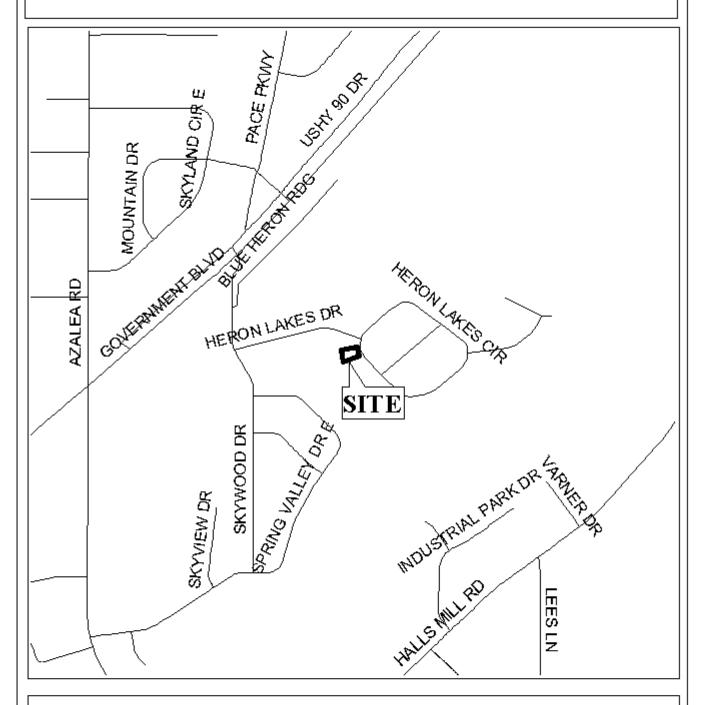
Lakes Drive)

REMARKS The applicant is requesting one-year extensions of a previously approved one-lot subdivision, with the maximum allowable site coverage from 35% to 37% in a single-family residential subdivision.

Both the PUD and subdivision applications were approved in May 2003, and this is the first extension since the PUD was originally approved. There has been no change in conditions within the surrounding area that would affect the PUD as previously approved; nor have there been changes to the Zoning Ordinance that would affect the previous approval. However, as no street construction is required, the applicant should be advised that a 2nd extension is unlikely.

RECOMMENDATION Based upon the preceding, it is recommended that these requests for extension be approved, however, a <u>second</u> extension would be unlikely.

LOCATOR MAP



APPLICATION NUMBER Extension DATE May 6, 2004

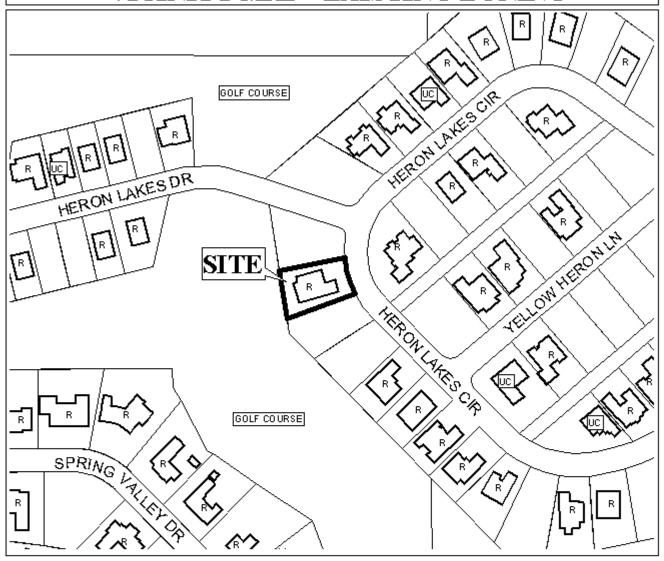
APPLICANT Heron Lakes Subdivision, Phase One, Resubdivision of Lot 61

REQUEST Subdivision and Planned Unit Development

Z

NTS

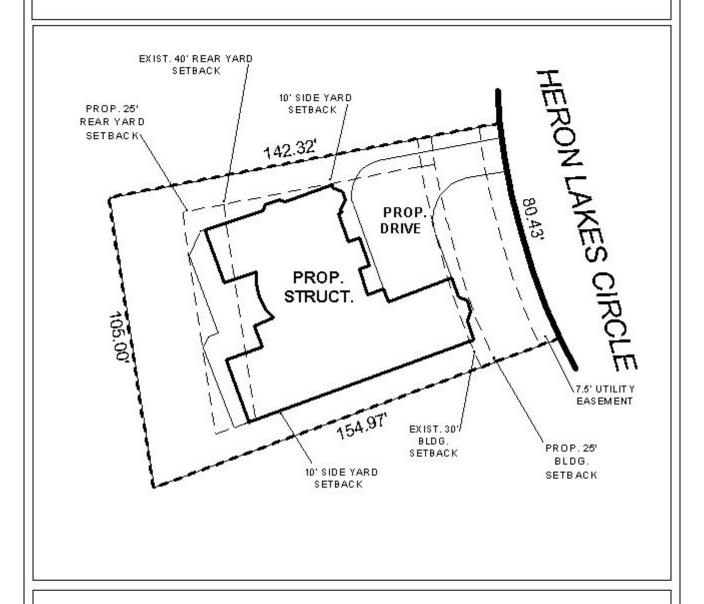
PLANNING COMMISSION VICINITY MAP - EXISTING ZONING



The site is surrounded by single-family residential dwellings.

EXTENSION

SITE PLAN



The site is located on the West side of Heron Lakes Circle, 75' South of Heron Lakes Drive. The plan illustrates the existing and proposed setbacks along with the proprosed structure and drive.

APPLICATION NUMBER Extension DATE May 6, 2004

APPLICANT Heron Lakes Subdivision, Phase One, Resubdivision of Lot 61

USE/REQUEST Subdivision and Planned Unit Development

