#### **EXTENSION**

## PLANNED UNIT DEVELOPMENT & SURDIVISION STAFF DEPORT

SUBDIVISION STAFF REPORT Date: March 1, 2007

 $\mathbf{APPLICANT} \qquad \qquad \mathbf{A \& B - 10, LLC}$ 

**DEVELOPMENT NAME** Breydon Square Subdivision

**LOCATION** South side of Old Shell Road, 270'+ East of Wilroh Drive

East.

**CITY COUNCIL** 

**DISTRICT** District 7

**PRESENT ZONING** R-1, Single-Family Residential

**AREA OF PROPERTY**  $3.3 \pm \text{Acres}/15 - \text{Lots}$ 

**CONTEMPLATED USE** Planned Unit Development Approval to allow reduced lot

widths, sizes, and setbacks in a single-family residential

subdivision.

**REMARKS** The applicant is requesting a one year extension of a previously approved PUD and Subdivision.

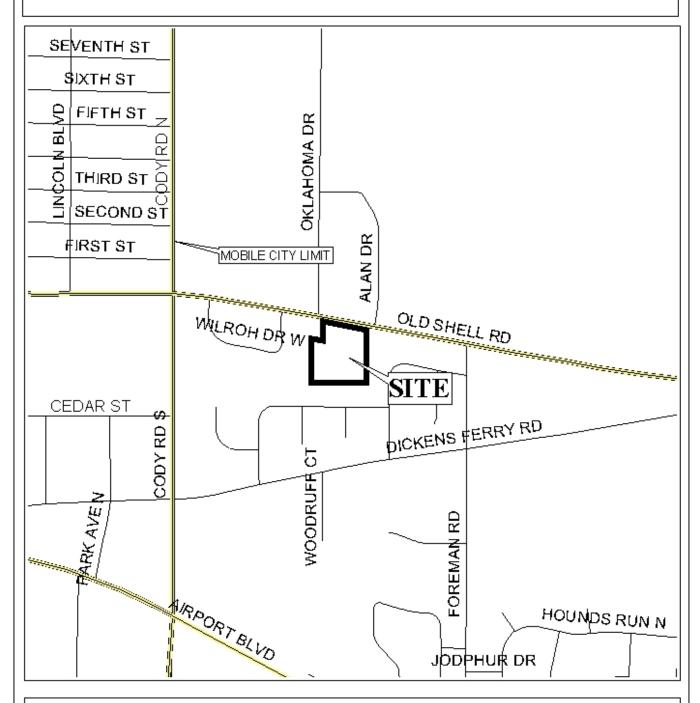
This is the first request for extension since the original approvals in 2006. There have been no changes in conditions in the surrounding area that would affect the PUD or subdivision as approved, nor have there been changes to the Zoning Ordinance or Subdivision Regulations that would affect the previous approvals.

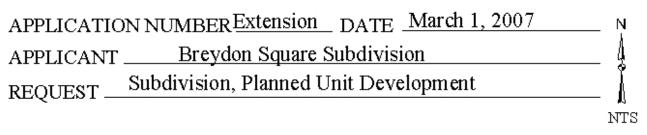
It should be noted that street construction and several conditions concerning drainage were required as a result of these approvals could be considered justification for extension.

**RECOMMENDATION PUD:** Based on the preceding, it is recommended that this application for extension be approved.

**SUBDIVISION:** Based on the preceding, it is recommended that this application for extension be approved.

### LOCATOR MAP

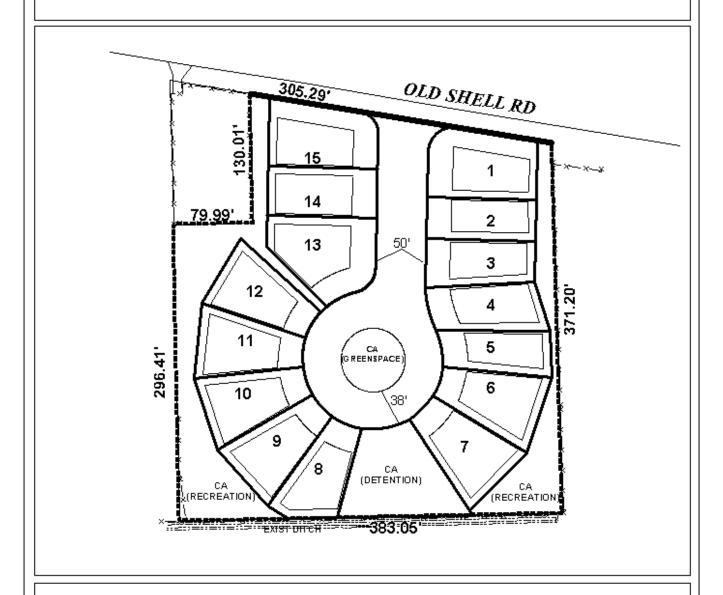




# PLANNING COMMISSION VICINITY MAP - EXISTING ZONING OKLAHOMA DR ALAN DR OLD SHELL-RD R COBBLESTONE WAY W HEDGESTONE WAY The site is surrounded by single-family residential units.

APPLICATION NUMBER \_\_Extension DATE \_\_March 1, 2007 APPLICANT \_\_\_\_\_ Breydon Square Subdivision REQUEST \_\_\_\_ Subdivision, Planned Unit Development \_\_\_\_\_ NTS \_\_\_\_ NTS

## SITE PLAN



The site plan illustrates the proposed development

APPLICATION	NUMBER Extension DATE March 1, 2007	N λ
APPLICANT_	Breydon Square Subdivision	<sup>‡</sup>
REQUEST	Subdivision, Planned Unit Development	1
		NTS