Date: May 18, 2006

PLANNED UNIT DEVELOPMENT & SUBDIVISION STAFF REPORT

NAME Forest Cove Subdivision, Unit Three and Unit Four

(Rester & Coleman Engineers, Inc., Agent)

SUBDIVISION NAME Forest Cove Subdivision, Unit Three and Unit Four

LOCATION (South side of Tulane Drive, 125'+ East of Belle Wood

Drive East, extending to the West side of Forest Dell Road,

725'+ North of its South terminus)

CITY COUNCIL

DISTRICT District 7

PRESENT ZONING R-1, Single-Family Residential

AREA OF PROPERTY 137 lots/ $44.4\pm$ acres

CONTEMPLATED USE Reduced lot widths and sizes, reduced building setbacks,

and increased site coverage in a single-family residential

subdivision.

TIME SCHEDULE

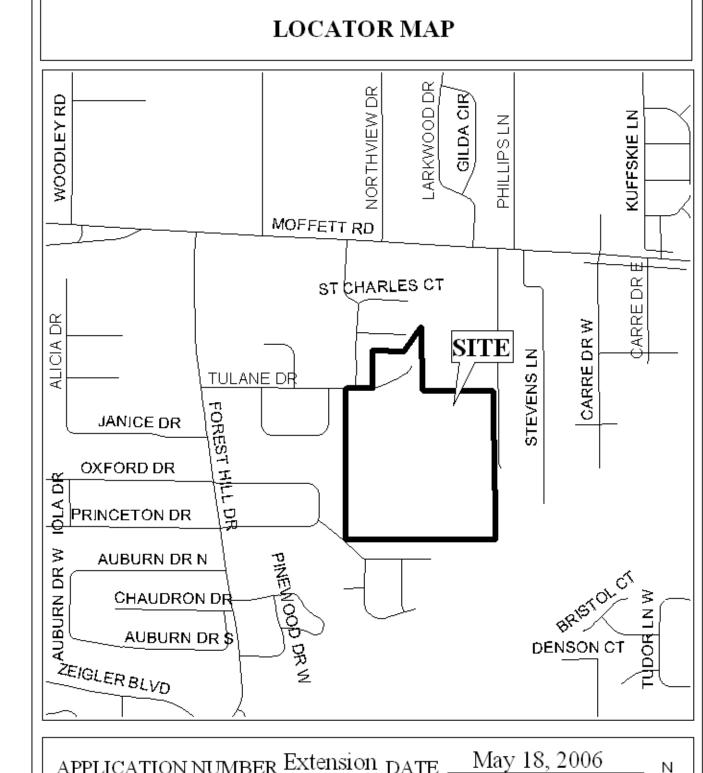
FOR DEVELOPMENT Immediately

REMARKS The applicant is requesting a one year extension of a previously approved PUD and Subdivision. The applications were originally approved in 2005, no units have been recorded, and this is the first request for extension.

There have been no changes in the area, nor have there been changes to the regulations that would impact the previous approvals.

RECOMMENDATION *Planned Unit Development*: Based on the preceding, it is recommended that the application for extension be approved.

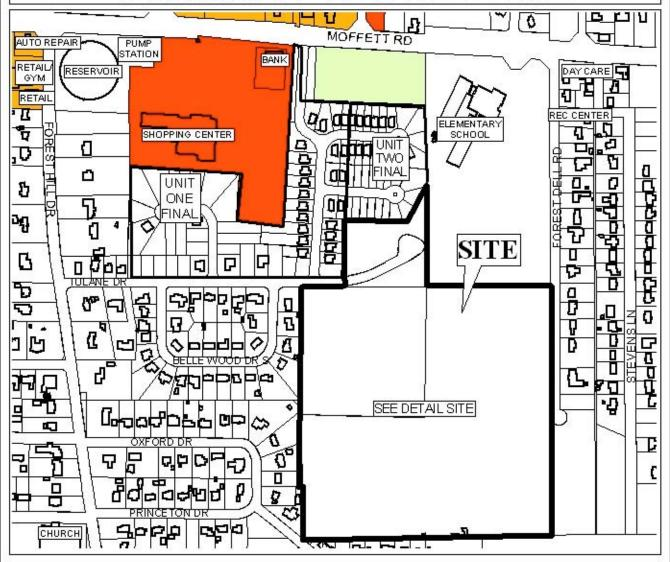
Subdivision: Based on the preceding, it is recommended that the application for extension be approved.



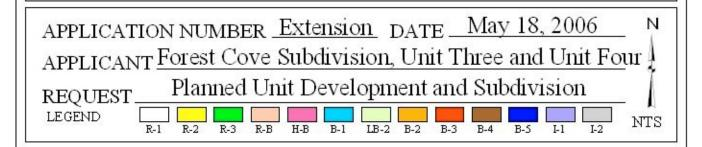
APPLICATION NUMBER Extension DATE May 18, 2006

APPLICANT Forest Cove Subdivision, Unit Three and Unit Four REQUEST Planned Unit Development and Subdivision

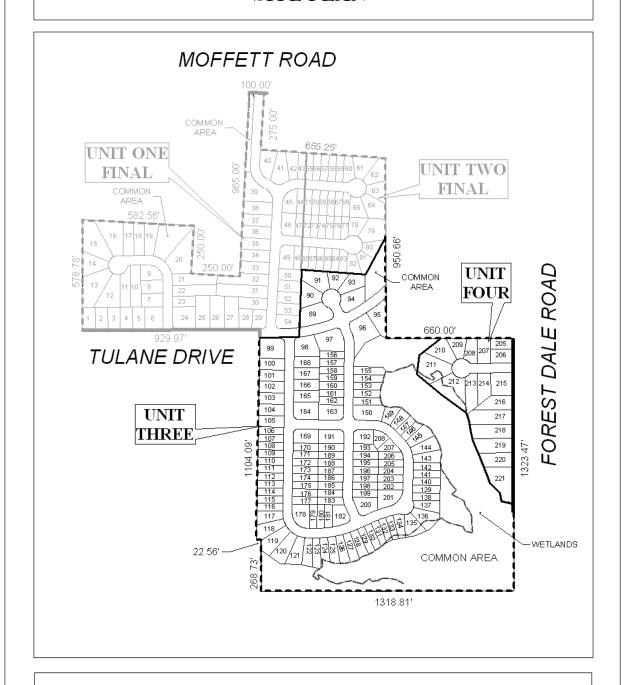
PLANNING COMMISSION VICINITY MAP - EXISTING ZONING



The site is located in an area of mixed land use.



SITE PLAN



The site is located on the South side of Moffett Road at the South terminus of Northview Drive. The plan illustrates the proposed lots and existing wetlands.

APPLICATION NUMBER Extension DATE May 18, 2006

APPLICANT Forest Cove Subdivision, Unit Three and Unit Four

REQUEST Planned Unit Development and Subdivision



NTS

TYPICAL LOT DETAIL FOR SETBACKS

