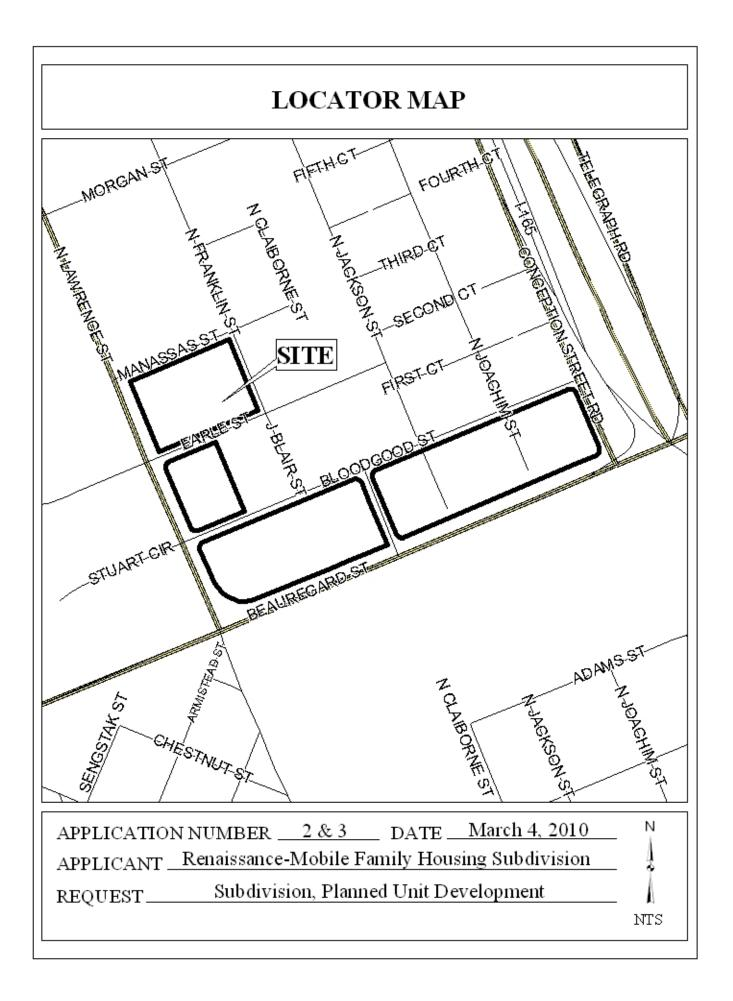
PLANNED UNIT DEVELOPMENT& SUBDIVISION STAFF REPORTDate: March 4, 2010

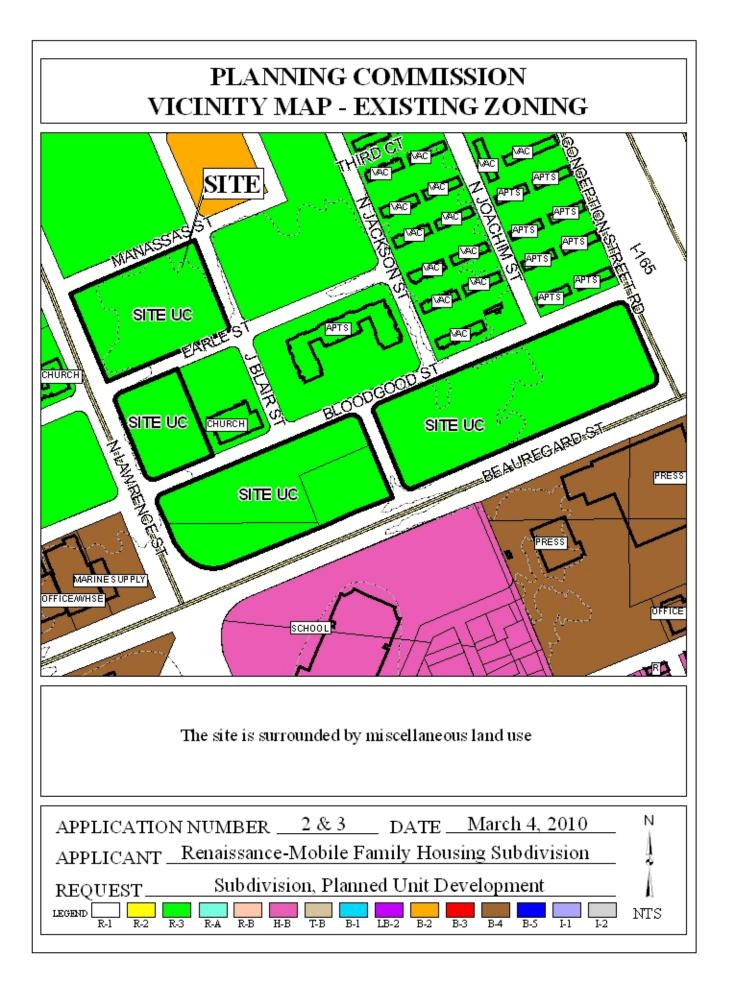
DEVELOPMENT NAME	Renaissance-Mobile Family Housing Subdivision
SUBDIVISION NAME	Renaissance-Mobile Family Housing Subdivision
<u>LOCATION</u>	Area bounded by Beauregard Street, Lawrence Street, Bloodgood Street and Conception Street; East side of Lawrence Street extending from Bloodgood Street to Earle Street and the block bounded by Lawrence Street,
	Manassas Street, J Blair Street and Earle Street

<u>REMARKS</u> The applicant is requesting one-year extensions of a previously approved Planned Unit Development to allow multiple buildings on single building sites, and Subdivision approval to create 6 lots.

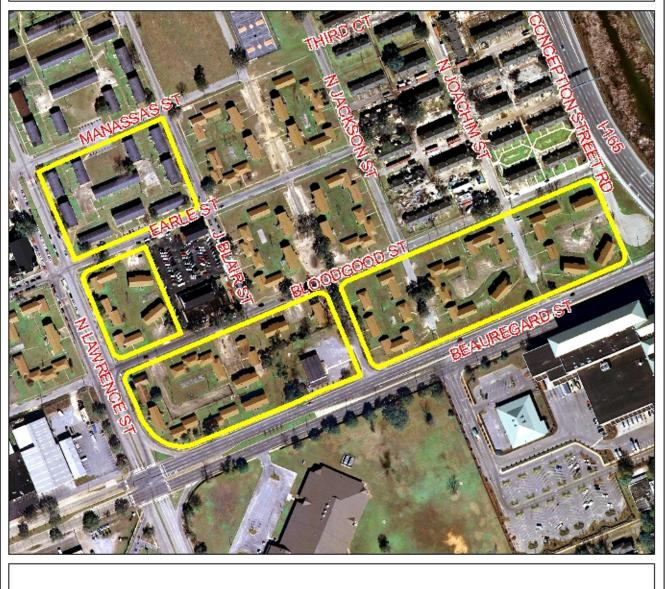
This is the first extension since the PUD and Subdivision applications were approved in March, 2009. There have been no changes in the condition of the surrounding area that would affect the subdivision as previously approved, and there have been no changes to the regulations that would affect the previous approval.

<u>RECOMMENDATION</u> Based on the preceding, it is recommended that these requests for extension be approved.





PLANNING COMMISSION VICINITY MAP - EXISTING ZONING



The site is surrounded by miscellaneous land use

APPLICATION NUMBER
2 & 3
DATE
March 4, 2010
N

APPLICANT
Renaissance-Mobile Family Housing Subdivision
Image: Subdivision</t

